The lighthouse in Świnoujście

Świnoujście

The lighthouse is located in the Świnoujście - Warszów district (eastern part of the city), on the Wolin Island, at Bunkrowa Street 1, near the estuary to the sea. To get to the lighthouse you need to use the ferry. A winding road that surrounds the port leads to the lighthouse.

The lighthouse was built in 1857. The construction of the lighthouse began in 1854 and lasted until 1857. On December 1, 1857, the lighthouse shone its light for the first time. The object is made of face brick, 69 meters high. Over 300 steps lead to the top of the lighthouse. It is one of the tallest lighthouses in Poland, and also on the entire Baltic coast. The tower overlooks the port, the forested coast of Międzyzdroje, and the resorts on the Uznam island. The lantern gives light with a range of 46 km. Since 1958, the lighthouse also sends a radio signal in the Mors alphabet. Currently, the lighthouse also emits red light. Currently, the lighthouse is under the supervision of the Maritime Office in Szczecin. In the years 1998-2000 the lighthouse was thoroughly renovated. The facility was made available to tourists only in 2000. Next to the lighthouse, there is the Lighthouse and Sea Rescue Museum. The museum was established in buildings previously inhabited by lighthouse keepers. Navigational equipment can be seen in the museum. Some of the museum exhibits are available outside, e.g. old boats and anchors.

DETAILED INFORMATION

ADDRESS


Bunkrowa 1, 72-600 Świnoujście

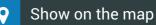
OPEN HOURS

from July to August: 10:00-20:00 outside the holidays: 10:00-18:00

COORDINATES

53.9160076596, 14.2834697357 53° 54' 58", 14° 17' 0"







Cameras



Show

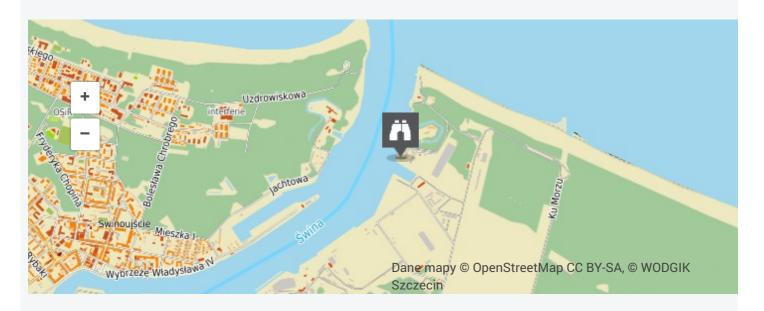
Media







Geolocation



COMMENTS

Sign in to leave a comment.







the Regional Operational Programme for the West Pomeranian Voivodeship for the years 2007 to 2013.